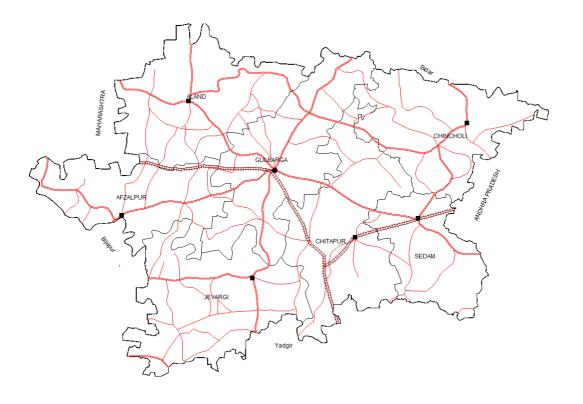




## GOVERNMENT OF INDIA MINISTRY OF WATER RESOURCES CENTRAL GROUND WATER BOARD

## **GROUND WATER INFORMATION BOOKLET GULBARGA DISTRICT, KARNATAKA**



SOUTH WESTERN REGION BANGALORE MARCH 2013 केन्द्रीय भूमि जल बोर्ड, जल संसाधन मंत्रालय, भारत सरकार, भूजल भयन, एन एच. - 4, फरीदाबाद.

सुशाल गुप्ता

11278



#### Sushil Gupta Chairman

Central Ground Water Board, Ministry of Water Resources, Government of India, Bhujal Bhawan, NH-IV, Faridabad.

#### FOREWORD

Groundwater is an essential component of the environment and economy. It sustains the flow in our rivers and plays an important role in maintaining the fragile ecosystems. The groundwater dependence of agrarian states like Karnataka is high. Recent studies indicate that 26 percent of the area of Karnataka State is under over exploited category and number of blocks is under critical category. In view of the growing concerns of sustainability of ground water sources, immediate attention is required to augment groundwater resources in stressed areas. Irrigated agriculture in the state is putting additional stress on the groundwater system and needs proper management of the resources.

Central Ground Water Board is providing all technical input for effective management of ground water resources in the state. The groundwater scenario compiled on administrative divisions gives a better perspective for planning various ground water management measures by local administrative bodies. With this objective, Central Ground Water Board is publishing the revised groundwater information booklet for all the districts of the state.

I do appreciate the efforts of Dr. K.Md.Najeeb, Regional Director and his fleet of dedicated Scientists of South Western Region, Bangalore for bringing out this booklet. I am sure these brochures will provide a portrait of the groundwater resources in each district for planning effective management measures by the administrators, planners and the stake holders.

Sushil Gupta CHAIRMAN

#### PREFACE

Ground water contributes to about eighty percent of the drinking water requirements in the rural areas, fifty percent of the urban water requirements and more than fifty percent of the irrigation requirements of the nation. Central Ground Water Board has decided to bring out district level ground water information booklets highlighting the ground water scenario, its resource potential, quality aspects, recharge – discharge relationship, etc., for all the districts of the country. As part of this, Central Ground Water Board, South Western Region, Bangalore, is preparing such booklets for all the 30 districts of Karnataka state, of which six of the districts fall under farmers' distress category.

The Gulbarga district Ground Water Information Booklet has been prepared based on the information available and data collected from various state and central government organisations by several hydro-scientists of Central Ground Water Board with utmost care and dedication. This booklet has been prepared by Vedanayagam, Sri.J.Benjamin Scientist 'Β', under the quidance of Dr.K.R.Sooryanarayana, Scientist-D, Central Ground Water Board, South Western Region, Bangalore. The figures were prepared by S/Sri. H.P.Jayaprakash, Scientist-C and J.Sivaramakrishnan, Assistant Hydrogeologist. The efforts of Report processing section in finalising and bringing out the report in this format are commendable.

I take this opportunity to congratulate them for the diligent and careful compilation and observation in the form of this booklet, which will certainly serve as a guiding document for further work and help the planners, administrators, hydrogeologists and engineers to plan the water resources management in a better way in the district.

कुमुलजीब

(Dr. K.Md. Najeeb) Regional Director

## **GULBARGA DISTRICT AT A GLANCE**

SI. No.	Items	Statistics							
1.	General Information								
	(i) Geographical area (sq. km.)	10950							
	i) Administrative Division (as on 2005 - 06)								
	(a) Number of Taluks	7 (Aland, A							
		Gulbarga, C							
		Chittapur,							
		Jewar							
	(b) Number of Panchayats/ Villages	337 / 1							
	(iii) Population (as per 2011 Census)	25648							
	(iv) Average Annual Rainfall (mm)	738	3						
2.	Geomorphology	1							
	(i) Major physiographic units	Table I							
	(ii) Major Drainage	Krishna &	Bhima						
3.	Land Use (sq. km.)								
	(i) Forest area (ha)	3531							
	(ii) Net area sown (ha)		842636						
	(iii) Cultivable area (ha)	8325	-						
4.	Major soil types	Deep black soil, Mediu							
		black soil & lateritic s							
5.	Area under principal crops (as on 2008 - 09)	Crops	Area						
			(ha)						
		Jowar	222945						
		Bajra	24033						
		Gram	156081						
		Tur	327398						
		Paddy	4031						
		Wheat	16557						
		Cotton	16567						
		Groundnut	6289						
		Sunflower	105181						
		Sugarcane	14578						
6.	Irrigation by different sources (Area (ha) & Number of	Area	Number						
	structures) (As per Third Census of Minor Irrigation	irrigated							
	Schemes 2000-01)	(ha)							
	(i) Dug wells	23110	16610						
	(ii) Tube wells/ Bore wells	23356	8556						
	(iii) Tanks / Ponds	689	-						
	(iv) Canals	33941	-						
	(v) Other sources: (a) Lift Irrigation Schemes	(a)2604	3523						
	(b) Surface Flow irrigation	(b)961	250						
	(vi) Net irrigated area	75300	ha						

7.	Number of ground water monitoring wells of Central Gro on 31.03.2011)								
	(i) Dug wells	73							
	(ii) Piezometers	24							
8.	Predominant Geological Formations	Granite, Gneiss, Basalt Limestone							
9.	Hydrogeology								
	(i) Major water bearing formation	Granite, Gneiss, Vesicular Basalt & Limestone							
	(ii) Pre - monsoon depth to water level during May 2011 (in mbgl)	1.87 to 16.75							
	(iii) Post – monsoon depth to water level during Nov. 2011 (in mbgl)	0.68 to 11.98							
	(iv) Long term water level trend in 10 years (2002 – 2011) (ir	n m/year)							
	A t41 National Hydrograph Stations (NHS) water levels have shown rising trend in the range of 0.005 to 1.034 m/year while 14 NHS water levels have shown falling trend in the range of 0.002 to 0.*944 m/year								
10.	<ul> <li>(b) Post - monsoon</li> <li>At 53 National Hydrograph Stations (NHS) water levels have shown rising trend in the range of 0.010 to 1.230 m/year, while at 7 NHS water levels have recorded falling trend in the range of 0.025 to 0.391 m/year.</li> <li>Ground water exploration by Central Ground Water Board (as on 31.03.11)</li> </ul>								
10.	(i) Number of wells drilled (EW, OW, PZ, SH, Total)	(a) Exploratory well -							
		82+32=114 (b)							
		Observation well -							
		29+5=34							
		(c) Piezometer - 29							
		(d) Slim hole – 2							
		TOTAL - 179							
	(ii) Depth Range (mbgl)	9 to 302.3							
	(iii) Discharge (litres per second)	0.0136 to 9.49							
	(iv) Storativity (S)	1.30 x 10 <sup>-1</sup>							
		to							
	(v) Transmissivity (m <sup>2</sup> /day)	5.90 x 10 <sup>-2</sup>							
11.	Ground water quality	5.90 x 10 <sup>-2</sup> 0.72 to 370							
11.	Ground water quality (i) Presence of chemical constituents more than permissible limit	5.90 x 10 <sup>-2</sup> 0.72 to 370 Fluoride & Nitrate							
	Ground water quality (i) Presence of chemical constituents more than permissible limit (ii) Type of water	5.90 x 10 <sup>-2</sup> 0.72 to 370							
	Ground water quality (i) Presence of chemical constituents more than permissible limit (ii) Type of water Dynamic ground water resource (2009)	5.90 x 10 <sup>-2</sup> 0.72 to 370 Fluoride & Nitrate Calcium – Magnesium Bicarbonate Type							
	Ground water quality (i) Presence of chemical constituents more than permissible limit (ii) Type of water Dynamic ground water resource (2009) (i) Net ground water availability (ham)	5.90 x 10 <sup>-2</sup> 0.72 to 370 Fluoride & Nitrate Calcium – Magnesium Bicarbonate Type 63789							
	Ground water quality (i) Presence of chemical constituents more than permissible limit (ii) Type of water Dynamic ground water resource (2009) (i) Net ground water availability (ham) (ii) Total Annual Ground Water Draft (ham)	5.90 x 10 <sup>-2</sup> 0.72 to 370 Fluoride & Nitrate Calcium – Magnesium Bicarbonate Type 63789 25382							
<mark>11.</mark> 12.	Ground water quality (i) Presence of chemical constituents more than permissible limit (ii) Type of water Dynamic ground water resource (2009) (i) Net ground water availability (ham)	5.90 x 10 <sup>-2</sup> 0.72 to 370 Fluoride & Nitrate Calcium – Magnesium Bicarbonate Type 63789							

13.	Awareness & Training activity							
	(i) Mass awareness programmes organized	2						
	(a) Date	(i) 14.02.02						
		(ii) March 1999						
	(b) Place	(i) Gulbarga						
		University						
		(ii) Mines & Geology						
		office, Gulbarga						
	(ii) Water management Training Programmes organized	Nil						
14.	Artificial recharge & rainwater harvesting	Nil						
	(i) Projects completed by CGWB (No. & amount spent)							
	(ii) Projects under technical guidance of CGWB							
15.	Ground water control & Regulation							
	(i) Number of OE blocks	Nil						
	(ii) Number of Critical blocks	Nil						
	(iii) Number of blocks notified	Nil						
16.	Major ground water problems & issues	A small percentage of area comes under SEMI CRITICAL CATEGORY chitapur taluk. Sedam, Chincholi & Chittapur taluks						
		experience mild drought condition in spite of consistent rainfall.						
		Fluoride & Nitrate concentration beyond permissible limit is reported in ground water of few areas falling in Shorapur, Shahpur, Jewargi, Gulbarga & Afzalpur taluks.						

## 1.0 Introduction

#### 1.1 Location

Gulbarga district lies in the northern part of Karnataka between  $16^{\circ}42' - 17^{\circ}46'$  N. latitudes and  $76^{\circ}04' - 77^{\circ}41'$  E. longitudes, with a geographical area of 10950 sq. km. The district is bounded by Bidar district in the north, Bijapur district in west, Yadgir district in south and Andhra Pradesh in the east.

#### 1.2 Administrative set up

Gulbarga is the district headquarters. The district comprises of 7 taluks namely, Aland, Afzalpur, Gulbarga, Chincholi, Chittapur, Sedam and Jewargi, (Figure 1). There are 220 Gram Panchayats,918 Villages.

## 1.3 Population

Population of the district (2011 Census) is 2564892 with an average population density of 233 per km<sup>2</sup>.

## 1.4 Drainage

Krishna and Bhima Rivers drain the district. They constitute the two major river basins of the district. Kagna and Amarja are the two sub - basins of Bhima River, which occur within the geographical area of the district. Drainage Map of Gulbarga district is illustrated in **Figure 2**.

## 1.5 Crops & Irrigation practices

About 75% of the geographical area of the district is under cultivation. Irrigation through dug wells is more prevalent in Aland, Gulbarga, & Afzalpur taluks, whereas, irrigation in Jewargi taluk is through canal of Upper Krishna Project. Lift Irrigation Schemes are under implementation along Bhima River.

The crops cultivated in the district are mainly rain fed. The major crops of the district are jowar, bajra, gram, tur, groundnut, sunflower and sugarcane. The irrigated crops are rice, wheat and sugarcane.

#### **1.6** Activities carried out by Central Ground Water Board (CGWB)

Previous works have been carried out by CGWB, South Western Region (SWR), in different parts of Gulbarga district under Systematic Hydrogeological Surveys (1976 - 77, 1986 - 87), Reappraisal Hydrogeological Surveys (1991 - 92, 1993 - 94, 1997 - 98 & 1998 - 99) and Exploratory Drilling Programme to study and update the various aspects of ground water regime and quality. Monitoring of spatial and temporal change in ground water level in the district is being done by CGWB, SWR, through established monitoring stations viz. dug wells & piezometers (**Figure 3**), four times annually, viz. May, September, November & January.

## 2.0 Rainfall & Climate

The southwest monsoon sets in the middle of June and extends till the end of September. Bulk of the annual rainfall occurs during this season, which constitutes over 78% of the annual rainfall. Significant rainfall occurs during the winter monsoon owing to northeastern monsoon, which constitutes 9% of the annual rainfall. Normal Rainfall of the district is 7738 mm (2001 - 2010) and actual rainfall is 674 mm (2011).

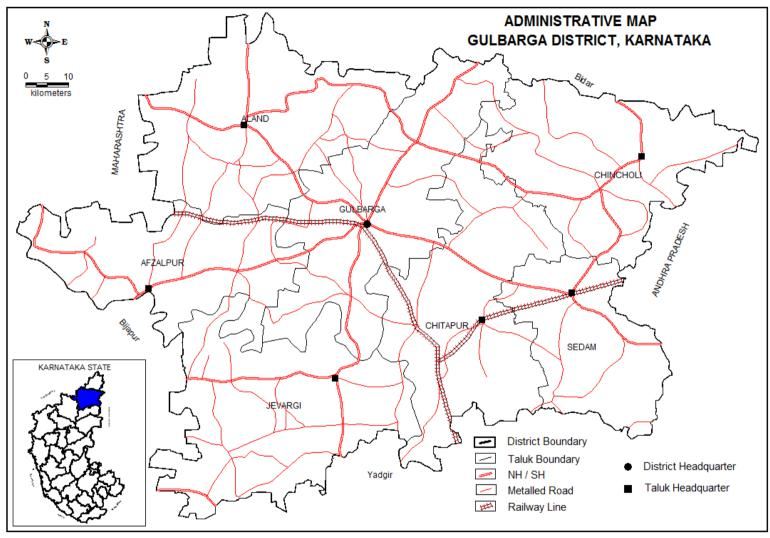


Fig.1

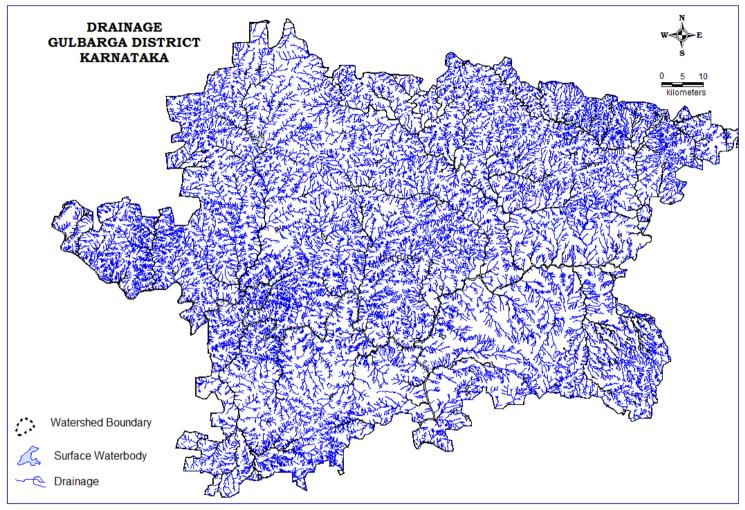
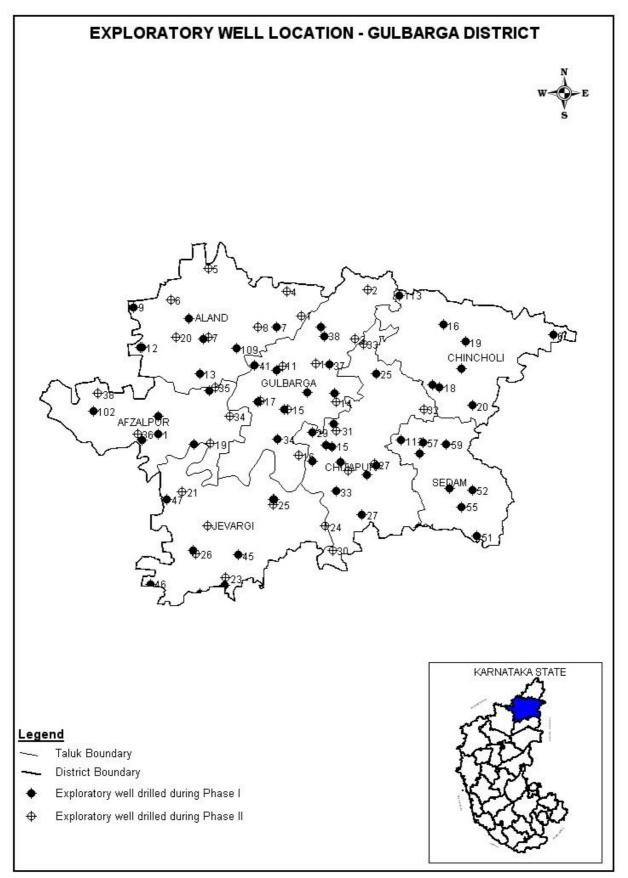


Fig.2





46. Although, consistent normal rainfall is prevalent, Sedam, Chincholi & Chitapur taluks experience mild drought conditions.

Gulbarga district lies in the northern plains of Karnataka and has semi - arid type of climate. Dry climate prevails for most part of the year. December is the coldest month with mean daily maximum and minimum temperatures being 29.5°C & 15° to 10°C respectively. During peak summer, temperature shoots up to 45°C. Relative humidity varies from 26% in summer to 62% in winter.

## 3.0 Geomorphology & Soil Types

The northern part of the district represents a plateau, typical of Deccan Trap terrain and is deeply indented with ravines. The southern part represents undulating terrain with sparsely distributed knolls & tors.. The ground elevation varies significantly from 340 m amsl in southeast to 620 m amsl in the north. The regional slope is towards south and southeast.

The soil types in the district are deep black, medium black soil, shallow soil and lateritic soil. The deep & medium black soil covers practically the entire district's area, except a small portion towards the northern part of the district. Black soil has been derived from basaltic rocks and varies in colour from medium to deep black. Its thickness varies from 0.5 to 3.6 m. Infiltration rate of shallow, medium and deep black soil is moderate to poor. Infiltration rate of medium black soil recorded in the district is 2.5 cm/hr.

Lateritic soil occurs in small extent towards the northern part of the district and its thickness varies from 1.0 to 5.0 m. It has moderate to good infiltration characteristics.

## 4.0 Ground water scenario

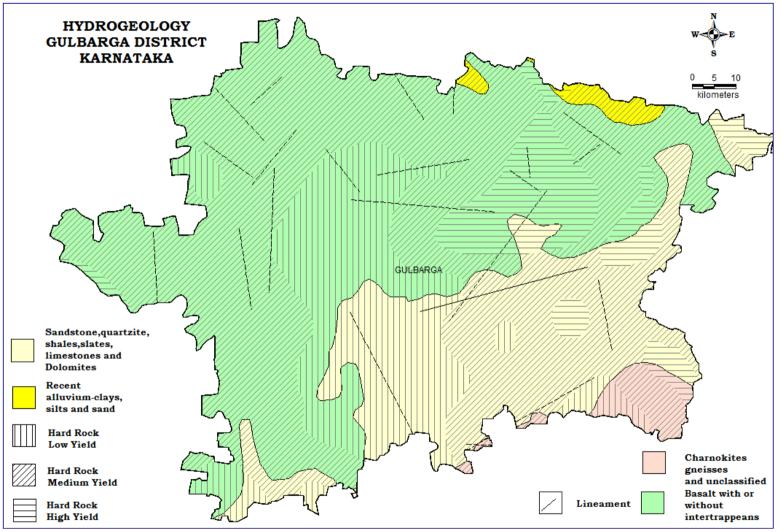
## 4.1 Hydrogeology

The southern part of the district comprises the Peninsular Gneiss and granites. Central, northeastern and southwestern part comprises of sedimentary formations viz. sandstone, quartzite, shale, slate, limestone and dolomite (**Figure 4**). Deccan Trap basalts cover northern and northwestern parts. A small portion in the north is covered by alluvium and in the northeastern part by laterite.

## 4.1.1 Occurrence of ground water

Major ground water bearing formations are granite, gneiss, limestone and vesicular basalt. Ground water occurs in weathered, fractured & jointed zones of these formations. In weathered zones ground water occurs in phreatic condition, whereas in the fractured & jointed formation it occurs in semi-confined to confined condition. The main source of recharge to ground water is precipitation, followed by seepage from canals and return flow from irrigation.

Deccan Trap basalts, which comprise different flows, fractures & interstitial pore spaces of vesicular zone, are good repositories of ground water. In limestone, solution cavities are considered to be more potential than weathered and fractured zones. Laterite have primary porosity and are considered to be moderately good aquifer.





#### 4.1.2 Depth to water level

Out of 73 National Hydrograph Station (NHS) dug wells located in Gulbarga district, the depth to water levels recorded during pre and post monsoon periods are 1.87 to 16.75 mbgl and 0.68 to 11.98 mbgl respectively (**Figure 5 & 6**). The map depicts that a major part of the district has moderately deep water levels between 5 to 10 mbgl during pre – monsoon period.

Depth to water level in 24 NHS piezometers in the district during pre – monsoon (May 2011) and post – monsoon (Nov. 2011) periods were in the range of 1.20 to 15.70 mbgl and 1.01 to 13.36 mbgl respectively.

#### 4.1.3 Seasonal ground water level fluctuation

Subsequent to seasonal rainfall, ground water level records a rise, indicating recharge to ground water. During pre-monsoon period there is depletion of ground water level due to exploitation, natural discharge and no recharge. This is manifested as fall in ground water level during pre-monsoon period. Therefore, ground water level in general shows a receding trend from December to May.

Seasonal water level fluctuation (May & November 2011) as observed in 60 NHS dug wells indicate that in 85% of NHS there is rise in ground water level in the range of 0.032 to 1.309 m, whereas in 14% of NHS there is fall in ground water level in the range of 0.024 to 1.602 m.

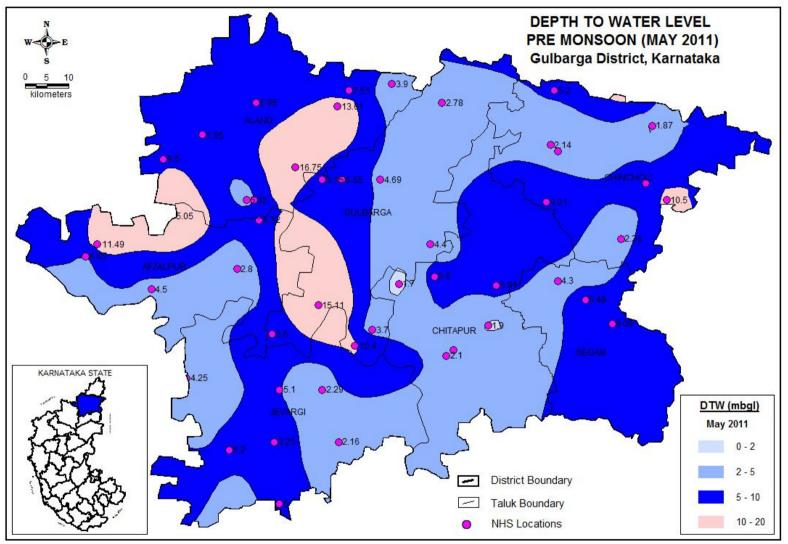
Seasonal water level fluctuation as observed in 12 NHS piezometers indicate that there is rise in ground water level in the range of 0.060 to1.630 m and fall in the range of 0.151 to 0.181 m.

#### 4.1.4 Long – term water level trend

Pre-monsoon ground water level data for NHS in Gulbarga district, water level trend (2002 – 2011) of 41 NHS show rise in the range of 0.005 to 1.034 m/year. Similarly, for 14 NHS falling trend in the range of 0.002 to 0.944 m/year. Rising water level trend during pre – monsoon period may be attributed to less ground water draft and recharge through canal, tanks or reservoir.

Post – monsoon water level trend (2002 – 2011) indicate that in 53 NHS there is rise in the range of 0.010 to 1.230 m/year. Similarly, water level trend of 7 NHS show fall in the range of 0.025 to 0.391 m/year. Falling water level trend during post – monsoon period may be attributed to poor recharge to ground water and excessive ground water draft. The long term water level fluctuation with respect to decadal mean is given in fig. 7 and 8.

In some NHS, rising trend of ground water level is observed in both pre and post monsoon periods, which indicates that there is good source for ground water recharge or generally ground water draft is less.





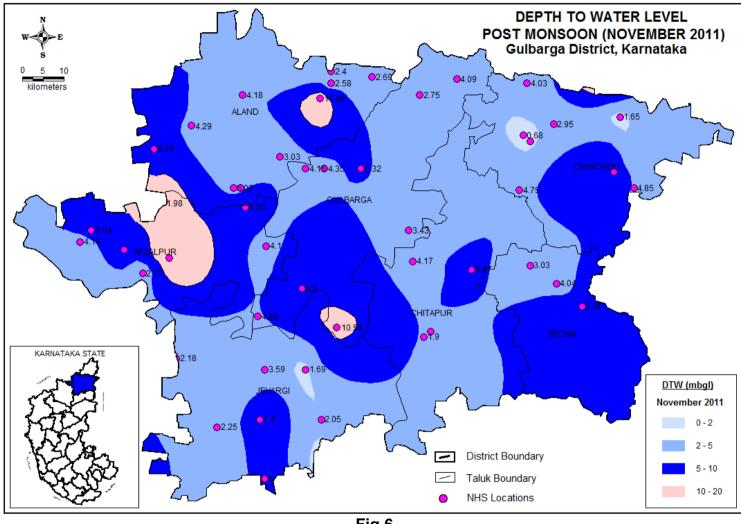


Fig.6

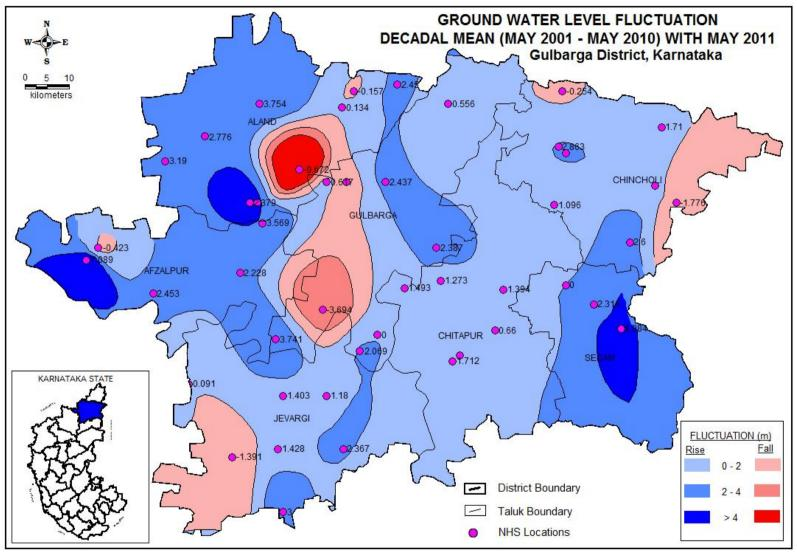


Fig. 7

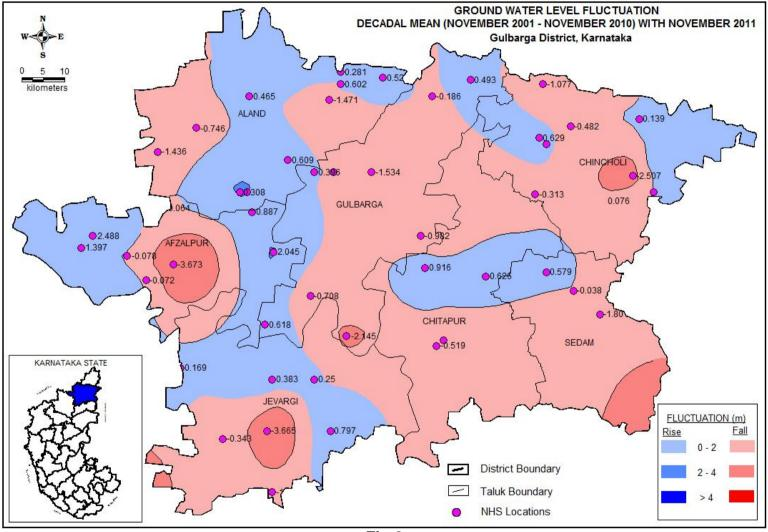


Fig.8

#### 4.1.5 Aquifer system encountered in the area

Under, ground water exploration programme of CGWB, in the district, attempt has been made to study aquifer geometry & parameters through drilling exploratory bore wells. The selection of sites of all such bore wells was done based on detailed hydrogeological investigation and geophysical surveys.

The aquifer zones in the area have been found to occur under phreatic condition at shallow depth primarily in the weathered formation, followed by semi – confined to confined condition in fractured & jointed formation at greater depth. Geological formations occurring in the district are Deccan Trap basalts, sedimentary of Bhima Formation and Peninsular gneisses & granites.

In Deccan Trap basalts, exploratory bore wells have been drilled to depth ranging from 20 to 101 mbgl. The thickness of weathered zone encountered ranges from 0.95 to 17m. Water bearing fractures occur within the depth range of 3.5 to 90 mbgl. Drill time discharge ranges from 0.40 to 3.7 lps. Transmissivity ranges from 16.50 to  $174 \text{ m}^2/\text{day}$ .

The depth of exploratory bore wells drilled in the sedimentary of Bhima Formation range from 18 to 92 mbgl. The thickness of weathered zone encountered range from 1.5 to 10 m. Water bearing fractures occur within the depth range of 4.5 to 92 mbgl. Drill time discharge ranges from 0.05 to 9.5 lps. Transmissivity ranges from 91.30 to  $370 \text{ m}^2/\text{day}$ .

The depth of exploratory bore wells drilled in gneisses and granite range from 8.0 to 90 mbgl. The thickness of weathered zone encountered range from 1.7 to 18.5 m. Water bearing fractures occur within the depth range of 7.5 to 90 mbgl. Drill time discharge ranges from 0.60 to 28.0 lps.

#### 4.2 Ground water resources

Taluk wise ground water resource potential as per the Ground Water Estimation Methodology (GEM) 1997 on March 2009 is mentioned in Table 1.

As illustrated in Table 1 and Map (Figure – 9) there is good scope for ground water exploitation in all the taluks of Gulbarga district. Out of 7 taluks of the district, 4 taluks are 99-100% Safe for ground water exploitation. In the remaining 3 taluks, viz. Afzalpur, Chitapur and Jewargi very small percentage of the entire area is categorized as Semi critical or Over exploited, while the maximum area of these taluks are safe for further ground water exploitation.

Net ground water availability in the district is65632 ham. Only a small portion of the district's area falls in command area. Considering total command and non- command area, almost entire district is categorized as Safe for future ground water development. The average stage of ground water development in the district is 57%.

#### 4.5 Unit area annual ground water recharge

Sustainability of ground water resource depends mainly on two factors viz. Annual ground water recharge and annual ground water draft. The annual ground water

recharge depends on the quantity and intensity of rainfall, the infiltration characteristics of the soil, the depth to ground water level, the slope of the area and the geomorphology. The ground water recharge is assessed separately for the monsoon and non monsoon period due to rainfall as well as due to other sources which includes return seepage from irrigated area, seepage from canals, water bodies, influent rivers etc The total ground water recharge is expressed in meters which can be arrived at by dividing the total annual ground water recharge by the area. In Karnataka state ,the unit area recharge is grouped into four categories viz.0.025-0.10m,0.10-0.15m, 0.15-0.25, and 0.25-0.5m. In Gulbarga major area falls in .025-.10m category and only oin Jevargi taluk it falls in 0.1 to 0.15m category (Fig.10).

GROUND WATER RESOURCES OF GULBARGA DISTRICT AS ON 2004											
	er M)	(HAM)	Domestic and industrial draft (HAM)	Total annual ground water draft (HAM)	Projected domestic and industrial draft 2025 (HAM)	Ground water availability for future irrigation** (HAM)	Average Stage of development (%)	STAGE OF DEVELOPMENT AS ON MARCH 2004			
TALUK	Net Ground water Availability (HAM)	Irrigation draft (H						SAFE AREA (%)	SEMI-CRITICAL AREA (%)	CRITICAL AREA (%)	OE AREA (%)
AFZALPUR	5004	4476	216	4691	237	537	94	85	-	-	15
ALAND	6720	5081	406	5486	493	1168	82	99	-	-	01
CHINCHOLI	6553	2374	500	2874	616	3564	44	100	-	-	-
CHITAPUR	3008	1579	448	2027	548	881	67	75	25	-	-
GULBARGA	8453	3705	617	4322	762	3986	51	100	-	-	-
JEVARGI	29845	3166	670	3836	1255	25455	13	85			15
SEDAM	4206	1871	275	2146	335	2000	51	99	01	-	-
Total	63789	22252	3132	25382	4246	37591					

Table 1: Taluk wise ground water resource potential of Gulbarga district, Karnataka.

#### 4.3 Ground water quality

Quality of ground water in the district, in general is good and potable. It is suitable for domestic and irrigation purposes. Water samples collected from NHS (dug wells) were analysed to decipher the quality of shallow aquifer. All important parameters viz. EC, pH & TDS are within permissible limit, whereas fluoride concentration beyond permissible limit has been found to occur in a few samples collected from , Jewargi, Gulbarga and Afzalpur taluks. Nitrate content beyond permissible limit has been found to occur in a few samples collected from , and Afzalpur taluk. Specific conductance ranges from 427 to 3550 micro mhos per cm at 25°C and chloride is in the range of 28 to 652 ppm, thus rendering it suitable for irrigation.

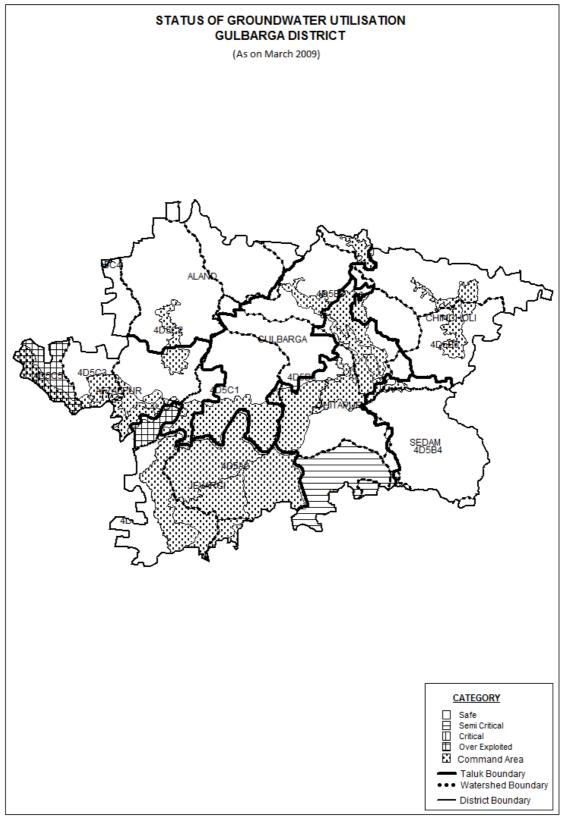


Fig. 9

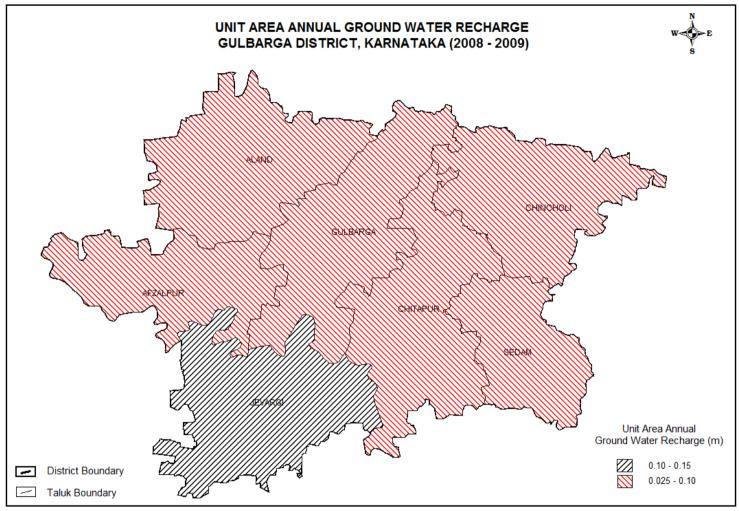


Fig 10

#### 4.4 Status of groundwater development

Dug wells are mainly the ground water abstraction structure in use for irrigation purposes in all the taluks, followed by shallow tube wells.. Lift irrigation schemes are also being executed to a large extent in Afzalpur, Jevargi and Sedam taluks respectively. Dug cum bore wells are not much in practice. The details of ground water abstraction structures constructed under various minor irrigation schemes in Gulbarga district are mentioned in **Table 2**.

SI.	Taluk	Dug	Shallow	Surface	Lift	
No.		wells	tube	flow	irrigation	
			wells	irrigation		
1.	Afzalpur	2233	2422	18	1837	
2.	Aland	5707	1615	24	169	
3.	Chincholi	998	948	33	314	
4.	Chitapur	895	777	43	219	
5.	Gulbarga	3810	1088	57	182	
6.	Jevargi	2212	519	12	645	
7.	Sedam	755	1187	63	157	
	TOTAL	16610	8556	250	3523	

 Table 2: Taluk wise ground water abstraction structures constructed under various minor irrigation schemes in Gulbarga district.

Source: iv th Census of Minor Irrigation Schemes 2006 – 07

#### 4.4.1 Afzalpur taluk

Afzalpur taluk is located towards the western part of Gulbarga district. Major water bearing formation in the area is Deccan Trap basalt. The depth of exploratory bore wells drilled by CGWB in the area is within the range 35 to 90 mbgl having drill time discharge between 0.5 and 5 lps.

2233 irrigation-dug wells exist (as per iv th Census of Minor Irrigation Schemes 2006 - 07), out of which, 1712 are functional. The water lifting device fitted in dug wells are generally electric pumps of 4 to 6 HP and 4 average pumping hour. Season wise irrigation potential created through dug wells is 1572 ha.

Out of 1909 irrigation shallow bore wells, 1775 are in use and are fitted mainly with electric pumps of 4 to 6 HP with an average pumping hour of 4. Season wise irrigation potential created through these bore wells is 2660 ha.

#### 4.4.2 Aland taluk

Aland taluk is located towards northwestern part of Gulbarga district. Major water bearing formation in the area is Deccan Trap basalt. The depth of exploratory bore wells drilled by CGWB in the area is within the range 39 to 80 mbgl having drill time discharge between 0.5 and 5 lps.

5707 irrigation-dug wells exist (as per iv th Census of Minor Irrigation Schemes 2006 - 07), out of which, 5534 are functional. The water lifting devices fitted in dug wells are generally electric or diesel pumps. Electric pumps of 4 to 6 HP are mainly in use

having 4 average pumping hours. Season wise irrigation potential created through dug wells is 8603 ha.

Out of 1143 irrigation shallow bore wells, 1118 are in use and are fitted mainly with electric pumps of 4 to 6 HP with an average pumping hour of 4. Season wise irrigation potential created through these bore wells is 2233 ha.

#### 4.4.3 Chincholi taluk

Chincholi taluk is located towards northeastern part of Gulbarga district. Major water bearing formation is Deccan Trap basalt followed by sediments of Bhima Formation. The depths of bore wells drilled by CGWB are within the range 44 to 82 mbgl and drill time discharge is within 0.30 to 9.5 lps.

998 irrigation-dug wells exist, (as per iv th Census of Minor Irrigation Schemes 2006 - 07), out of which, 903 are functional and in use for irrigation purposes. Water lifting device fitted in dug wells is mainly electric pump of 4 to 6 HP with average pumping of 4 hours. Season wise irrigation potential created through dug wells is 1499 ha.

Out of 673 irrigation shallow bore wells, 525 are in use. Water is being lifted from these tube wells primarily by electric pumps of 4 to 6 HP, with average pumping of 4 to 8 hours. Season wise irrigation potential created through bore wells is 1596 ha.

#### 4.4.4 Chitapur taluk

Chitapur taluk is located in the central part of Gulbarga district. Major water bearing formation is sedimentaries of Bhima Formation followed by basalt and granite gneiss. The depths of bore wells drilled by CGWB are within the range 20.50 to 92 mbgl and drill time discharge is within 0.15 to 5.96 lps.

895 irrigation-dug wells exist, (as per iv th Census of Minor Irrigation Schemes 2006 - 07), out of which, 608 are in use. Water lifting device fitted in dug wells is mainly electric pump of 2 to 6 HP with average pumping of 4 to 8 hours. Season wise irrigation potential created through dug wells is 849 ha.

Out of 623 irrigation shallow bore wells, 611are in use. Water is being lifted from these tube wells primarily by electric pumps of 2 to 6 HP, with average pumping of 4 to 8 hours. Season wise irrigation potential created through bore wells is 994 ha.

#### 4.4.5 Gulbarga taluk

Gulbarga taluk is located in the northern part of the district and is the District Headquarter. Major water bearing formation is Deccan Trap basalt followed by sedimentries of Bhima Formation. The depths of bore wells drilled by CGWB are within the range 20 to 90 mbgl and drill time discharge is within 0.13 to 2.3 lps.

3810 irrigation-dug wells exist, (as per iv th Census of Minor Irrigation Schemes 2006 – 07), out of which, 3438 are in use. Water lifting device fitted in dug wells is mainly electric pump of 2 to 6 HP with average pumping of 4 to 8 hours. Season wise irrigation potential created through dug wells is 4300 ha.

Out of 1012 irrigation shallow bore wells, 957 are in use. Water is being lifted from these tube wells primarily by electric pumps of 2 to 6 HP, with average pumping of 4 to 8 hours. Season wise irrigation potential created through bore wells is 1444 ha.

In addition to above, surface flow irrigation schemes are also under implementation.

#### 4.4.6 Jevargi taluk

Jevargi taluk is located in the western part of the district. Major water bearing formation is Deccan Trap basalt followed by sedimentries of Bhima Formation. The depths of bore wells drilled by CGWB are within the range 54.0 to 101 mbgl and drill time discharge is within 0.22 to 1.75 lps.

2212 irrigation-dug wells exist, (as per iv<sup>th</sup> Census of Minor Irrigation Schemes 2006 – 07), out of which, 2076 are in use. Water lifting device fitted in dug wells is mainly electric pump of 2 to 8 HP with average pumping of 4 to 8 hours. Season wise irrigation potential created through dug wells is 3774 ha.

Out of 347 irrigation shallow bore wells, 318 are in use. Water is being lifted from these tube wells primarily by electric pumps of 2 to 8 HP, with average pumping of 4 to 8 hours. Season wise irrigation potential created through bore wells is 947 ha.

## 4.4.7 Sedam taluk

Sedam taluk is located in the eastern part of the district. Major water bearing formation is sedimentries of Bhima Formation followed by granite gneiss. The depths of bore wells drilled by CGWB are within the range 9 to 90 mbgl and drill time discharge is within 0.10 to 9 lps.

755 irrigation-dug wells exist, (as per iv th Census of Minor Irrigation Schemes 2006 - 07), out of which, 634 are in use. Water lifting device fitted in dug wells is either electric or diesel pump of 2 to 6 HP with average pumping of 4 to 8 hours. Season wise irrigation potential created through dug wells is 620 ha.

Out of 1052 irrigation shallow bore wells, 779 are in use. Water is being lifted from these tube wells primarily by electric pumps of 2 to 6 HP, with average pumping of 4 to 8 hours. Season wise irrigation potential created through bore wells is 1159 ha.

## 5.0 Ground water management strategy

#### 5.1 Ground water development

Ground water development has reached 57% for the district as a whole and the district falls in the "SAFE" category. There is a lot of scope for further development of ground water resource.

Based on the annual ground water availability (Table 1) for future irrigation use it is proposed that the ground water development structures viz. dug wells, dug cum bore wells and bore wells can be constructed in the entire district, since a marginal portion of the district's area namely in Jewargi & Afzalpur taluks is categorised as semicritical and over exploited. Location of ground water abstraction structures may be decided based on local hydro geological condition and topography of the area, after scientific survey. Dug wells are the ideal (as also indicated in Table 2) and prevalent ground water abstraction structure in the district. Their diameter may be 4.5 to 5m and depth between 15 and 20m.

Dug cum bore wells may be constructed to tap the weathered and fractured zone wherever feasible, based on hydro geological considerations. The bore wells from the bottom of dug wells may be drilled up to a depth of 40 to 80m with a diameter of extension bore wells in the range of 100 to 152 mm.

Bore wells of 152 mm diameter can be constructed from the surface by lowering the casing pipe up to the semi-weathered formation and leaving the rest of bore well naked. The depth of bore wells in the range of 8 to 100m, yielding between 0.50 to 9.5 lps or more can be drilled at suitable sites after hydro geological and geophysical investigations.

#### 5.2 Water conservation & Artificial recharge

As per ground water resource assessment data, major part of the district is falling under SAFE category. The stage of ground water development in the district is 57%, which implies that there is enough scope for further ground water development. However, water conservation and artificial recharge to ground water methods may be adopted in SEMI CRITICAL pockets of Chitapur taluk as well as in non-command areas.

On the basis of data available, about 169,558 ha is the net area irrigated through canal, which constitutes a major part of all sources of irrigation. Hence, the canal command area may not require adoption of artificial recharge techniques. Thus, based on hydro geological conditions and terrain type, the area suitable for artificial recharge to ground water is depicted in Map (Figure 11).

Net area irrigated through tanks in the district is 11816 ha, of which maximum tank irrigated area 2789 ha, is in Gulbargai taluk followed by Chincholi(2234 ha) Sedam (1901 ha), Chitaput(1619 ha), Aland (1601 ha), Afzalpur (1149 ha) and Jevagiri (523 ha).

It is therefore, recommended that proper maintenance of existing tanks through desilting and construction of additional percolation tanks will help in recharging the phreatic zone. Sub-surface dykes may be constructed at suitable locations of the river course, preferably at those sites where the thickness of alluvium is more. In addition to these, infiltration dug/ bore wells and check dams are also feasible at suitable locations.

#### 6.0 Ground water related issues & problems

As the stage of ground water development in the district is only 57%, there is ample scope for exploitation of available ground water resource. A small percentage of area comes under SEMI CRITICAL category in Chitapur taluk.

Although consistent rainfall is prevalent in the district, Sedam, Chincholi and Chittapur taluks experience mild drought conditions.

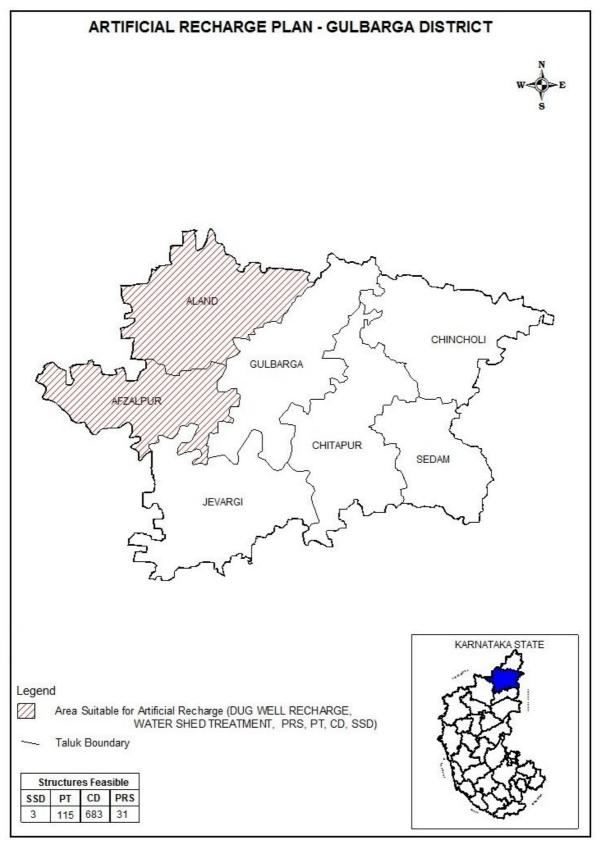


Fig.11

Quality of ground water in the district in general is good and potable. However, fluoride concentration beyond permissible limit has been found to occur in a few samples collected from , Jewargi, Gulbarga and Afzalpur taluks. Nitrate content beyond permissible limit has been found to occur in a few samples collected from Jewargi, Gulbarga, Chittapur and Afzalpur taluks.

## 7.0 Awareness & Training Activity

## 7.1(a) Mass Awareness Programme (MAP)

Central Ground Water Board, South western Region, Bangalore has organized MAP during March 1999 at Mines & Geology office in Gulbarga. The programme was attended by State Senior Geologist, BDO, Chairman of Gram Panchayat, Ex- MLA of Gulbarga constituency and local farmers. The programme was highly appreciated and was given wide publicity by the media.

MAP was also organized by CGWB on 14.01.2002 at Gulbarga University, on the theme"Artificial Recharge to ground water & roof top rainwater harvesting". The programme was presided over by the Vice Chancellor of Gulbarga University. The programme was attended by the students, officers of Central/ State government departments, representatives of NGOs & Voluntary Organizations and public.

Lectures on various aspects of ground water development, management and legislature were delivered by the scientists of CGWB on the occasion of two MAP organized at different venues in Gulbarga district.

## 7.1(b) Water Management Training Programme (WMTP) by Central Ground Water Board

Central Ground Water Board, Southwestern Region, Bangalore, has not organized WMTP in Gulbarga district. However, during subsequent Annual Action Plans, it is envisaged to organise WMTP at Gulbarga district.

#### 7.2 Presentations and lectures delivered in public forum

Lectures on various aspects of ground water development, management and legislature were delivered by the scientists of CGWB on the occasion of two MAP organized at different venues in Gulbarga district.

# 8.0 Areas notified by Central Ground Water Authority (CGWA)

Based on status of ground water utilisation in Gulbarga district, only in a marginal part of Afzalpur taluk over- exploitation of ground water is recorded. Apart from it, the entire district is categorised as SAFE from the point of view of ground water development. Therefore, no area is considered for notification by CGWA.

## 9.0 Recommendations

The district in general receives consistent rainfall; in spite of it mild drought condition prevails in Sedam, Chincholi and Chittapur taluks. To cope with the situation, the existing dug wells may be deepened and preference may be given to dug-cum-bore

wells to increase the yield. The district is categorised, as SAFE from the point of view of ground water development, thus there is scope for mitigating drought condition through judicious ground water exploitation. Artificial recharge to ground water through percolation tanks and rejuvenation of existing tanks by desilting will help in recharging the phreatic zone. Dug well recharge can also help in rejuvenating dry dug wells.

Fluoride concentration beyond permissible limit in ground water of some areas of Jewargi, Gulbarga and Afzalpur taluks may be of geogenic origin. The remedy could be use of surface water resource for drinking purpose.

Nitrate content beyond permissible limit in ground water samples of some areas in Jewargi, Gulbarga, Chittapur & Afzalpur taluks may be attributed to excessive use of fertilizer for agriculture. Thus leaching of nitrate in the phreatic zone occurs, which the dug wells normally tap. In such areas water from deep bore wells may be used for drinking purpose.